

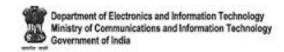


'Use of GIS in Information Planning & Decision Making' Workshop

Way Forward & Action Plan

March 2016

Department of Electronics and Information Technology (DeitY) Government of India



Way Forward



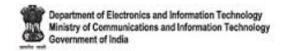
- Integration of Central/ State Ministries/ Departments on NCoG Platform
- Process:
- User Department:
 - ✓ GIS Working Group along with SeMT representative to be formed at State level
 - ✓ Undertake exhaustive GIS requirements
 - ✓ GIS data/maps availability to be analysed
 - ✓ Proposal to be submitted to NCoG (Sh Vinay Thakur vinay@gov.in)

Way Forward



Process:

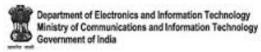
- ➤ NCoG:
 - ✓ Proposal evaluation
- Implementation Plan:
 - ✓ Separate link may be provided for User Depts. with their logo
 - ✓ Data ownership to remain with User Depts.
 - ✓ Application hosted to GI Cloud with necessary security mechanism
 - ✓ Access Authenticated & Role based
 - ✓ Customization of parameters/ features as per User Dept. needs



Way Forward



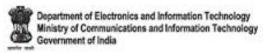
- Technology:
 - **✓**Open Source based
- Capacity Building:
 - ✓ Handholding & capacity building of User Depts. By NCoG
 - ✓ Regional workshops at various States/UTs: Supported by NCoG, DeitY





Support from NCoG

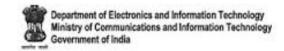
- Hardware Infrastructure:
 - ✓ Provide required hardware infrastructure support on Meghraj Cloud
- Technology framework
 - ✓ Develop and Customise the tools as per the requirements of line Departments/Ministries.
 - ✓ Continuous update and support of application as per requirements.





Support from NCoG Contd...

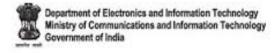
- Data Update and Porting
 - ✓ Assist in setting up the framework and methodology for data porting and data update mechanism on cloud.
 - ✓ Further data development and data update will be done by the owner department or by an implementing agency which can be a very specific to the technology framework supported by NCoG.
- Creation of Proof of Concept (POC) specific to requirement's of State Departments.
- Design and Development of framework on Integration of Existing application with NCoG GIS platform.



Action Plan



- Undertake GIS enablement requirements of State Departments
- Formation of GIS Working Group at State/UT level
- Analyze the GIS data/map sources
- Approach NCoG for Capacity Building & Awareness workshops
- Formulation of GIS enablement proposal for State/UT and submit to NCoG
- Request each State Department to nominate GIS, SPOC.





Thank You

vinay@gov.in

Mob: +91-9868227040

Ph: 011-30481618